CMapsAnalytics For Google Maps for Work



About Centigon Solutions Incorporated 2008: San Diego CA Our Mission: Help business enterprise professionals to think spatially through Location Intelligence.



Our Secrets to Location Intelligence Success

WHY IT STAKEHOLDERS CHOOSE IT

No IT footprint, low maintenance GIS is a feature, not a requirement Lots of features & resources Native extensions into BI (SAP)

WHY BUSINESS USERS LOVE IT

Consumer friendly Simplicity (no training) Access everywhere

CMapsanalytics



What happens when you use Location, Proximity, and Distance Effectively?

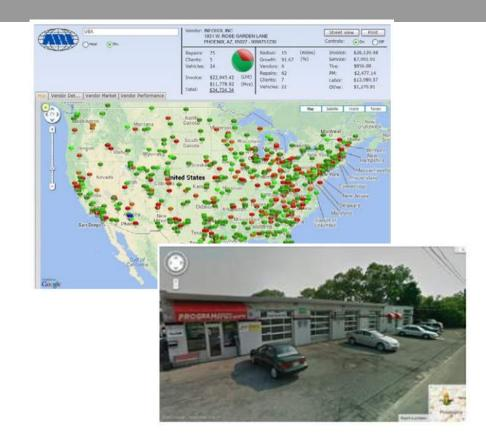
Maps from Nice to Have to Must Have
 2. Make Better Decisions
 3. Drive Higher User Adoption



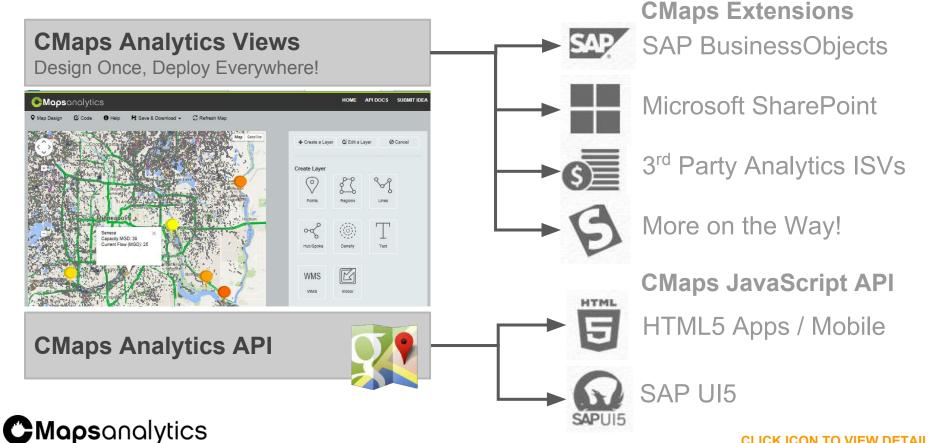
Customer Use Case

Drill down to sales territory, select vendors based on pre-determined KPI thresholds, use street geo data to negotiate new terms with vehicle repair and maintenance on behalf of customers.

ARI – "ARI's Vendor Management Dashboard increased our team's capacity to prioritize vendors by geography, lower preferred customer rates 50%, increase sales for our vendors by 20%, and reduce customer's overall maintenance costs by 20%"



CMaps Analytics Integration with Google Maps



CLICK ICON TO VIEW DETAILS



INTRODUCING CMAPS ANALYTICS API V2

- 1. Graduate enterprises from "thinking maps" to Location Intelligence
- 2. Provide amazing embedded location intelligence experiences
- 3. Work with platforms and partners to expand CMaps everywhere

http://centigontesting.com/centigonTestView/v2/RadiusDistanceOpportunityAnalyzer/CMapViewRadiusDistOppAnalyzer.html

CMaps Analytics Designer

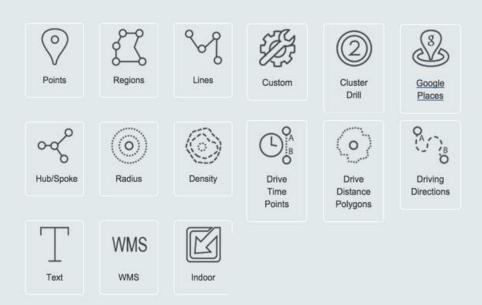
CMAPS DESIGNER

Design once, embed anywhere Google Maps foundation Over 15 Data Viz Types Optimized for Analytics Apps Improved lifecycle management

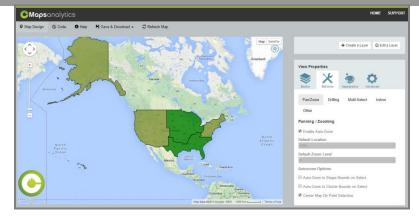
MacBook A.

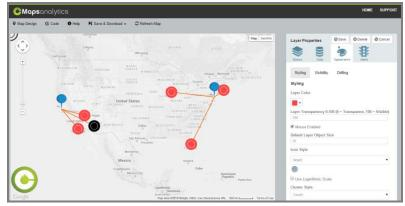
Layer F	Layer Properties		⊘ Save⊗ Delete⊘ Car		
		4.0			
Basics	Data	Appearance	Alerts		
Styling	Visibility	Drilling			
Drilling					
Drill Level					
1					
Drill When					
Layer Clicked					
rill Parent			*		
nv Laver Above M	0				

CMaps Designer



Accelerate Design without coding Familiar property sheet maps design Built in tools to filter, drill, aggregate, sort Increase BI User Adoption!







How it Works: Custom Apps

Your App



Define layer types and relationships Add behaviors, default data viz, properties Export template project

Connect and customize with JS API Integrate directly with your app

CMaps Extensions	Your HTML5 Apps	Partner Extensions					
CMaps Analytics Views / Templates							
CMaps Analytics Designer							
CMaps Analytic	s APIs	Q P					

Embed CMaps in your Commercial Apps





DecisionPoint[™] Dashboards Reinvented[™] http://antivia.com

By customer fulfilment center

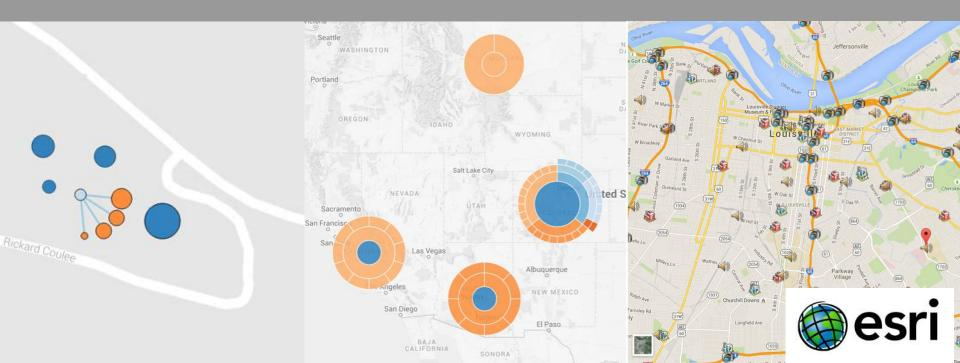
- Agile codeless design
- Inbuilt Interactivity
- Rapid deployment of dashboards against any data source

- Omi-channel delivery of BI Desktop and mobile
- Delivering value of Business Intelligence to the masses...not a select few



NEW CUSTOM LAYERS

Initially Available for CMaps Analytics API, soon available in SAP extensions.



What's Next: 2015 Roadmap

Expanded Integration

•SAP Lumira Toolkit

- Support for ESRI Layers
- SAP Design Studio

New Frontier: Indoor

Release of Indoor Map Designer



New Wave of Partner and OEM Integrations

Partner solutions with out of the box support for CMaps Analytics Designer views.



CMaps Cloud Services

Expanded Drive-time analyticsExpanded polygon geocoding

- •New D3 visualization types
- •Over 30 new maps templates

More Customer Success

ARI – "ARI's Vendor Management Dashboard increased our team's capacity to prioritize vendors by geography, lower preferred customer rates 50%, increase sales for our vendors by 20%, and reduce customer's overall maintenance costs by 20%"



1800.570.6806


sales@centigonsolutions.com

http://cmapsanalytics.com

Our Social Network:

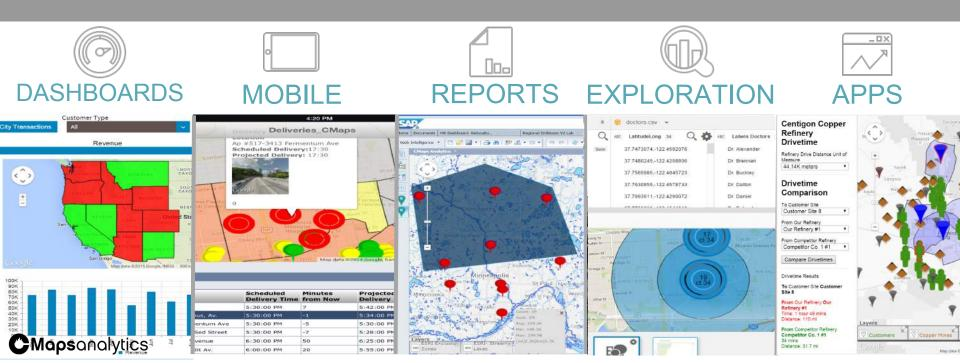
@cmapsanalytics.com http://facebook. com/centigonsolutions

Additional Slides As Needed



CMaps Analytics Extensions for SAP BusinessObjects

Consistent design and development with consumer maps (Google Maps) No servers, No IT footprint, No GIS skills required Includes everything you need to create Location Intelligence



Embedded Location Intelligence

Integrate CMaps Analytics views with SAP UI5 for geospatial apps. Combine with HANA or embed in SAP Fiori Apps



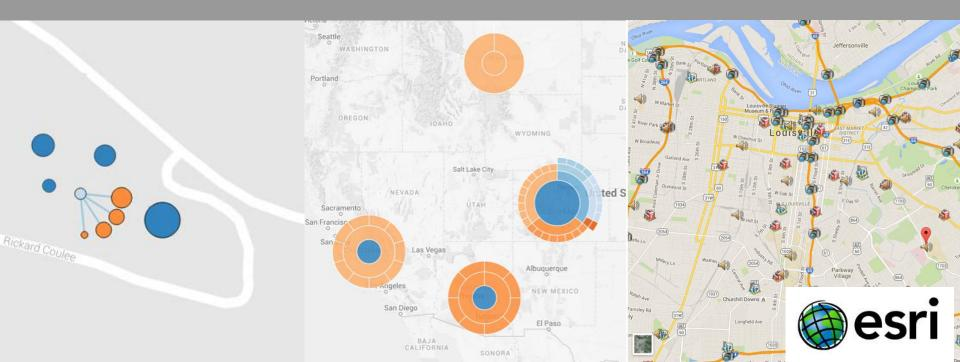
Extensions Overview - Right features for the right role

		IT / Developer	BI Professional	Power User / Analyst	Business User
VIEW &	CMaps Designer		X	XQ	Q
ANALYZE	SAP Dashboard Plugin	××	* ×	* 0	\mathbf{Q}
CREATE /	Webi Extension	××	X	XQ	XQ
DESIGN	Lumira Toolkit	>	* ×	* × 	\mathbf{Q}
INSTALL	CMaps JS API / SAP UI5			\mathbf{O}	\bigcirc
	**Design Studio	>		\mathbf{O}	\bigcirc
DEVELOP	Antivia Decision Point	X	X	XQ	\mathbf{O}

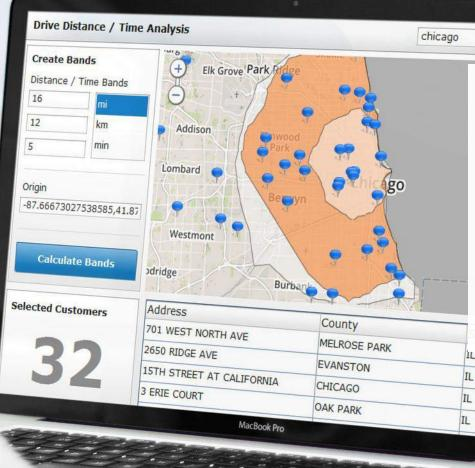


NEW CUSTOM LAYERS

Initially Available for CMaps Analytics API, soon available in SAP extensions.



Drive time / Distance Polygons



NEW DRIVE TIME ANALYTICS

Drive time / distance polygons
Drive distance matrix for points powered by Google Maps for Work
Single and multi- way point routing and optimization.

